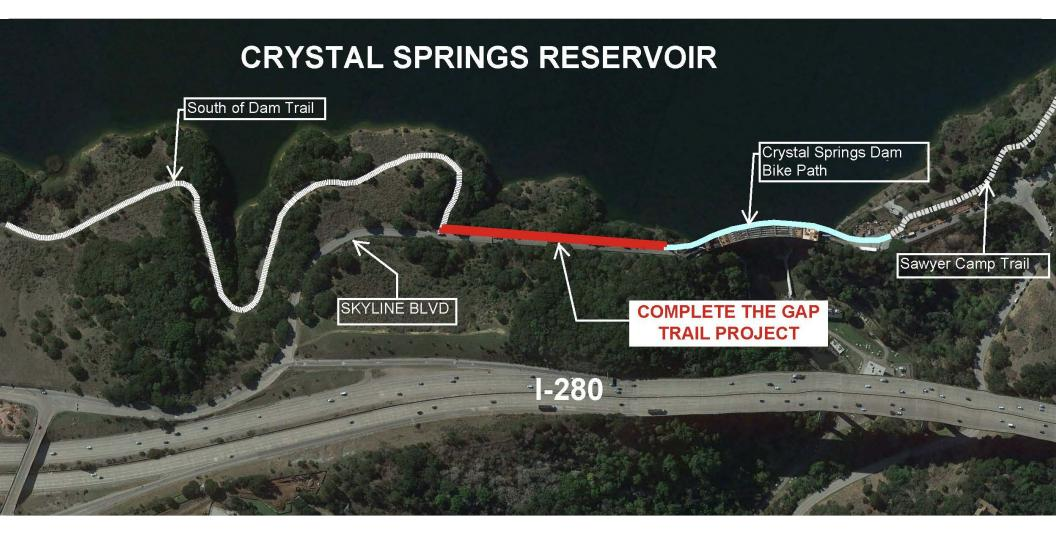


COMPLETE THE GAP (CTG) TRAIL PROJECT

County Project Manager: Cecily Harris Trail Design Consultants: Bellecci | Rincon | Fisher Design PM - Daniel Leary, Bellecci www.bellecci.com



NEXT STEPS



COMPLETE THE GAP (CTG) TRAIL PROJECT

NEXT STEPS



COMPLETE THE GAP (CTG) TRAIL PROJECT



COMPLETE THE GAP (CTG) TRAIL PROJECT

TRANSITIONS

PRELIMINARY DESIGN TASKS COMPLETED:

- 1. Topographic Survey
- 2. Existing Utility Mapping & Investigation
- 3. Nine Geotechnical Borings (30' Deep)
- 4. Biological Assessment
- 5. Cultural Assessment
- 6. Wood Rat Nests Location Survey
- 7. Oak Tree Locations and Caliper Survey
- 8. Site Cross Sections every 25'
- 9. Preliminary Layout Plans | Sections and
- **Cost Estimates: 4 Alternatives**
- **10.** Plan View Enlargements: 6 Alternatives
- 11. Photo-Simulations: 2 Alternatives

ALTERNATIVES STUDY



Skyline Boulevard

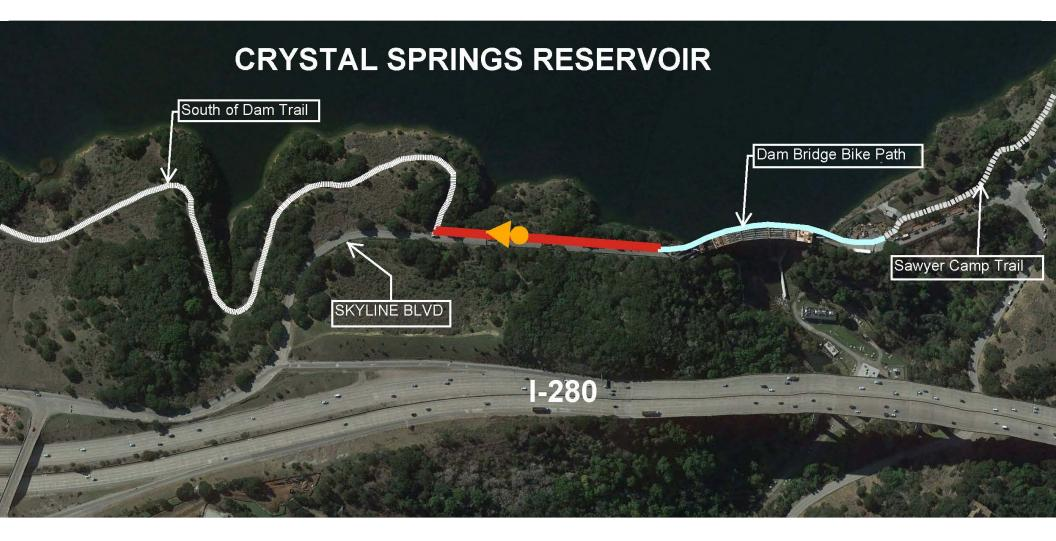
Reservoir

1	6" Curb	2.0' Permeable Gravel	Rub Rail	2' Gravel	8'-wide Asphalt	2' Gravel	Chain link
2	6" Curb	3.5' Permeable Gravel			8'-wide Asphalt	2' Gravel	Chain link
3	6" Curb	1.5' Permeable Gravel	Rub Rail	2' Gravel	6'-wide Asphalt	2' Gravel	Chain link
4	6" Curb	2.5' Permeable Gravel			9'-wide Asphalt	2' Gravel	Chain link

ALTERNATIVES STUDY

TRANSITIONS

NEXT STEPS




ALTERNATIVE 1





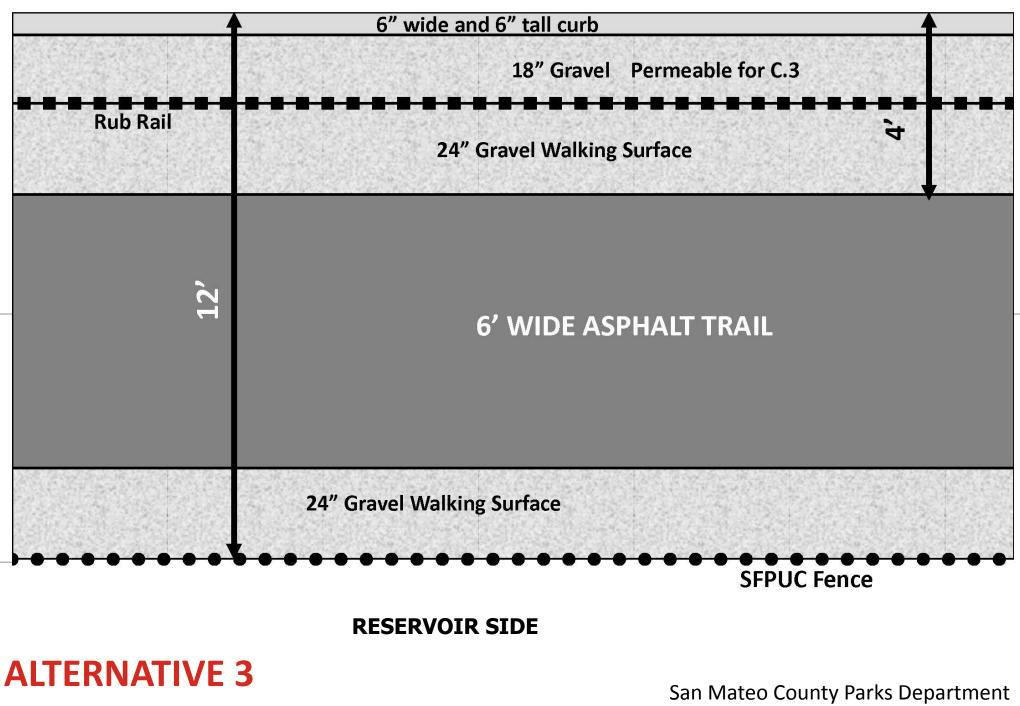




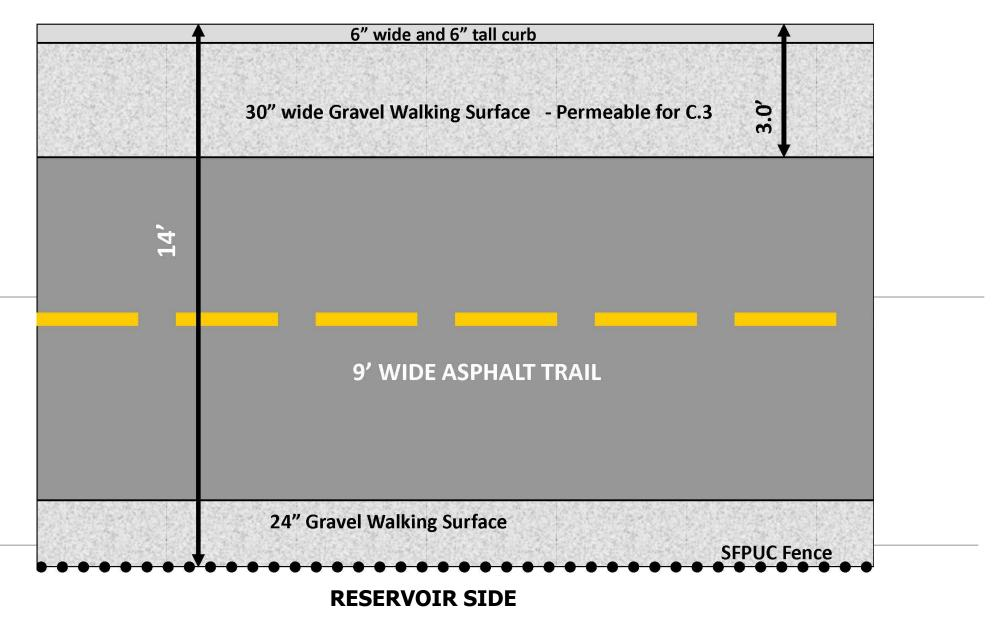
TRANSITIONS

NEXT STEPS

SKYLINE BOULEVARD




SKYLINE BOULEVARD



TRAIL ALTERNATIVES



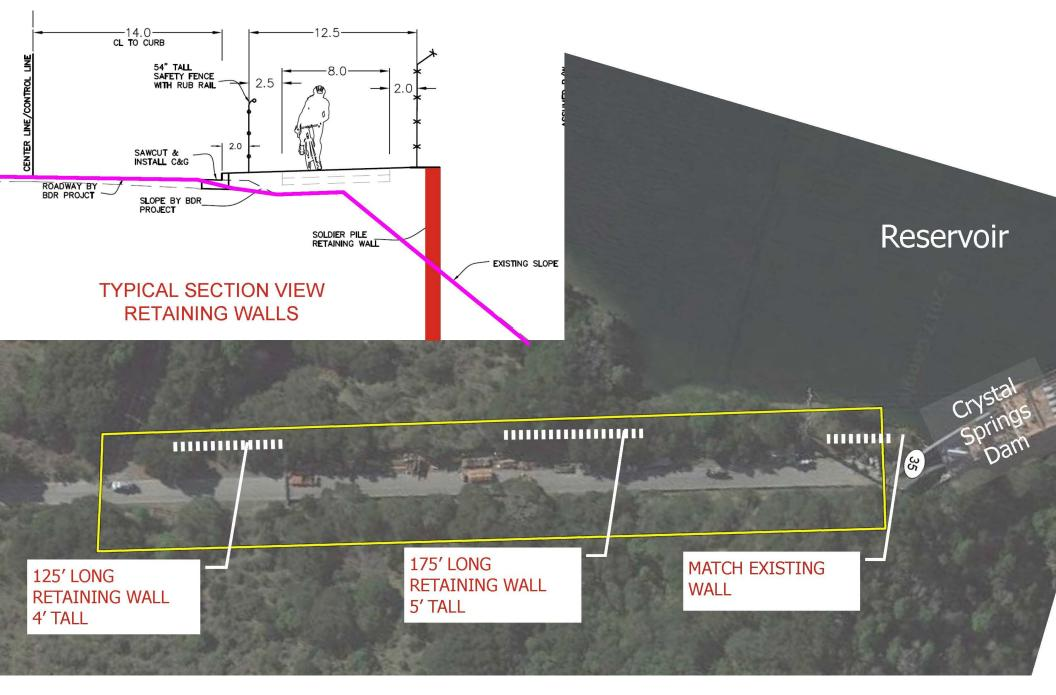
NEXT STEPS



RETAINING WALL



NEXT STEPS



RETAINING WALL



INTERSECTION | TRANSITIONS

TRANSITIONS

NEXT STEPS



INTERSECTION | TRANSITIONS

TRANSITIONS

NEXT STEPS



INTERSECTION | TRANSITIONS

EXISTING CONDITIONS

TRAIL ALTERNATIVES

TRANSITIONS

NEXT STEPS

COMPLETION DATES:

- Parks Commission
- BPAC
- Crystal Springs Dam
- Planning Commission
- Complete CEQA
- Construction Plans done
- PG&E Undergrounding
- Trail Construction Begins
- Trail Open

Fall 2017 Fall 2017 Spring 2018 Spring 2018 Spring 2018 Summer 2018 Fall 2018 Spring 2019 Fall 2019

COMPLETE THE GAP (CTG) TRAIL PROJECT



COMPLETE THE GAP (CTG) TRAIL PROJECT