## Bicycle and Pedestrian Advisory Committee

Committee Meeting | September 29, 2016

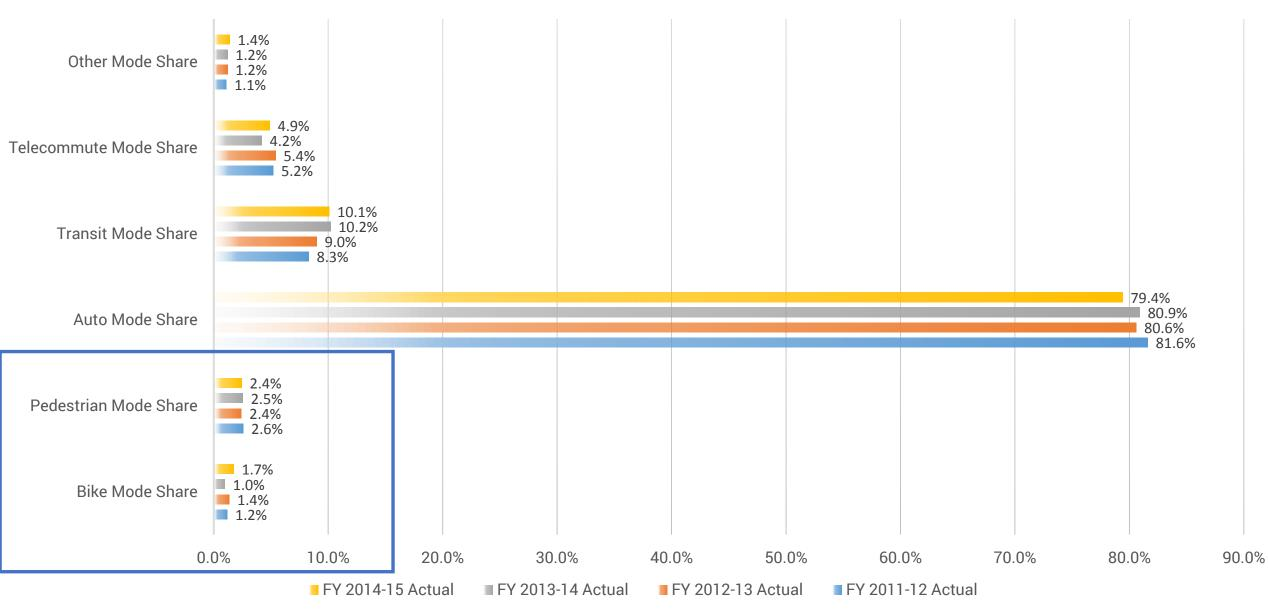
**Mission:** The BPAC works toward making San Mateo County a bicycle and pedestrian-friendly community where cyclists, pedestrians, and motorists thrive

Principles: Six E's
1) Education
2) Encouragement
3) Enforcement
4) Engineering
5) Equity
6) Evaluation

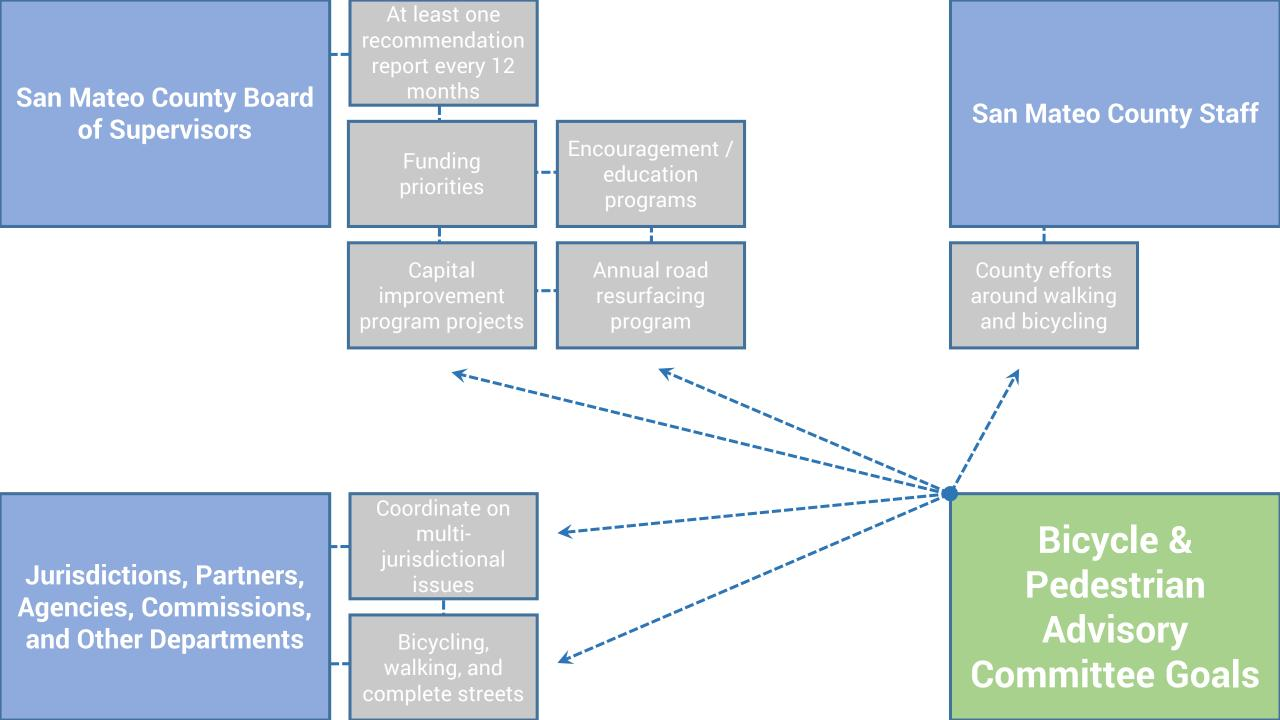
## San Mateo County Office of Sustainability Active Transportation Focus Areas:

- 2016 County Bicycle Map Update
- 2016 County Bicycle and Pedestrian Count
- Safe Route to Schools Grant
- Bike Month and Bike to Work Day
- Bicycle Friendly Community Award

#### HISTORICAL TREND FOR COMMUTE MODE CHOICE IN THE COUNTY OF SAN MATEO



Source: Metropolitan Transportation Commission, 2016. Vital Signs: Commute Mode Choice, San Mateo County. Available online at: http://www.vitalsigns.mtc.ca.gov/commute-mode-choice.



# Workflow

#### San Mateo County Staff

- 1. Receive presentations and updates on County bicycle and pedestrian efforts.
- 2. Provide recommendations on the Draft 2016 San Mateo Countywide Transportation Plan.
- 3. Provide recommendations on the County's annual road resurfacing program for 2017.
- 4. Provide recommendations on prioritized bicycle and pedestrian projects from the County's capital improvement project list.
- 5. Provide recommendations on other topics.

Jurisdictions, Partners, Agencies, Commissions, and Other Departments



Office of Sustainability's Active Transportation Program

- 2016 County Bicycle Map Update
- 2016 County Bicycle and Pedestrian Count
- Safe Route to Schools Grant
- Bike Month and Bike to Work Day
- Bicycle Friendly Community Award

#### **Department of Public Health**

Spatial Analysis of Bicycle and Pedestrian Collisions
 and Factors

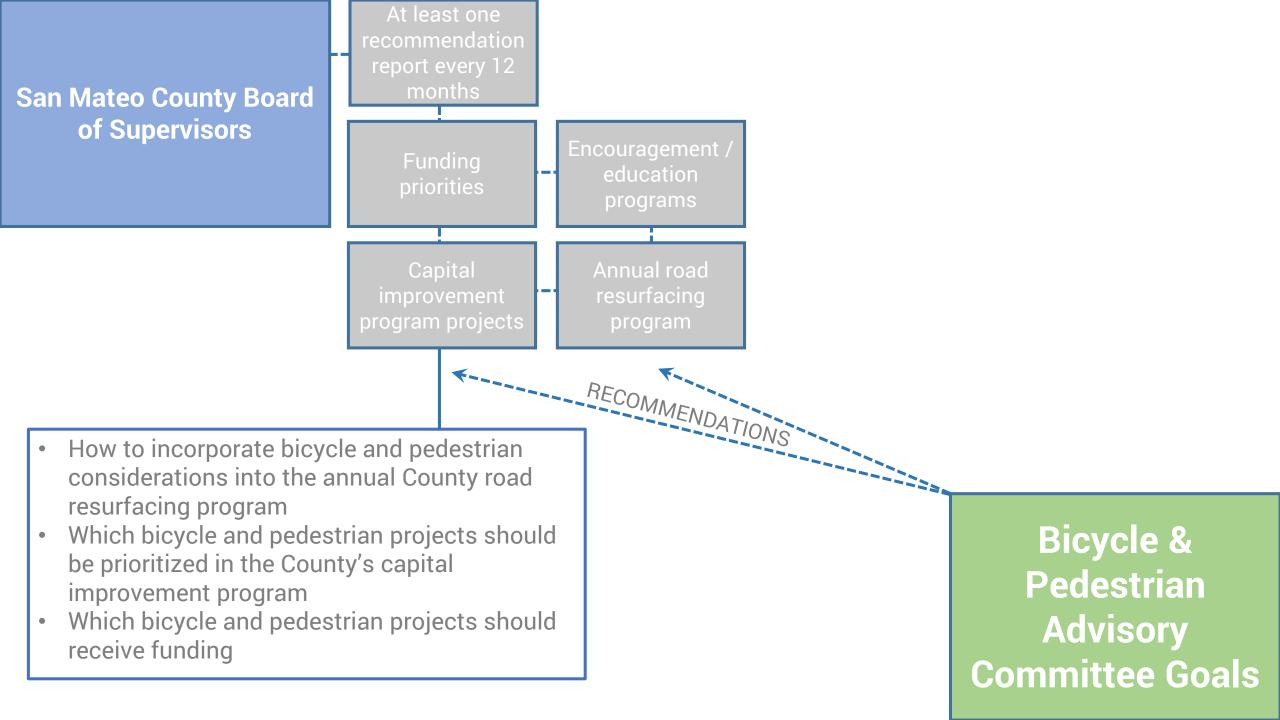
#### **Planning Department**

• North Fair Oaks Community Plan

San Mateo County Staff

County efforts around walking and bicycling

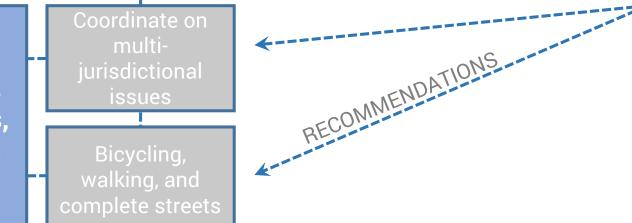
RECOMMENDATIONS



#### **Multi-Jurisdictional Issues**

- Redwood City 2020 Community Partnership
- C/CAG Updated Transportation Plan

Jurisdictions, Partners, Agencies, Commissions, and Other Departments



## **BPAC Timeline**

| 2016                             |  |   | 2017  |  |  |
|----------------------------------|--|---|---|--|--|
| September<br>29, 2016<br>Meeting | October 20,<br>2016 Meeting  | Feb 16, 2017<br>Meeting   | April 20, 2017<br>Meeting                                     | June 15, 2017<br>Meeting   |  |
| Develop Annual<br>Work Plan      | Adopt Annual<br>Work Plan<br>County<br>presentations on<br>bike and<br>pedestrian<br>initiatives and<br>plans<br>Review Draft<br>2016 Countywide<br>Transportation<br>Plan | Review the<br>County's annual<br>road resurfacing<br>program for 2017 | Review the<br>County's capital<br>improvement<br>project list | Prepare<br>recommendations<br>for Board of<br>Supervisors<br>meeting in July |  |

## Announcements

Draft 2016 San Mateo Countywide Transportation Plan 2040 (SMCTP 2040)

- The SMCTP 2040 is a long-range, comprehensive transportation planning document intended to articulate clear transportation planning goals and objectives.
- Builds upon and reflects the plans and strategies of transportation agencies within SM County and the Bay Area.
  Public comments due by Oct 31.

## Announcements

### Plan Bay Area 2040

- Plan Bay Area is a long-range integrated transportation and land-use/housing strategy through 2040 for the San Francisco Bay
- On July 18, 2013, the Plan was jointly approved by the Association of Bay Area Governments Executive Board and by the Metropolitan Transportation Commission.